# 2024 KANSAS SEVERE WEATHER AWARENESS Information Packet



### SEVERE WEATHER AWARENESS WEEK

March 4-8, 2024

### **TORNADO SAFETY DRILL**

Wednesday, March 6, 2024 11AM CST/10AM MST

# **Table of Contents**

Page Number

|  | 1 age Tumber |
|--|--------------|
|  |              |
| 2023 Kansas Tornado Overview   | 3            |
| Kansas Tornado Statistics by County  | 4            |
| Meet the 7 Kansas National Weather Service Offices                                       | 6            |
| 2023 Weather Summary for Extreme East Central and Northeast Kansas NWS Pleasant Hill, MO | 7            |
| 2023 Weather Summary for Southeast Kansas<br>NWS Springfield, MO                         | 9            |
| 2023 Weather Summary for Northeast and East Central Kansas<br>NWS Topeka, KS             | 11           |
| 2023 Weather Summary for North Central Kansas<br>NWS Hastings, NE                        | 13           |
| 2023 Weather Summary for Central, South Central and Southeast Kansas NWS Wichita, KS     | 15           |
| 2023 Weather Summary for Southwest Kansas NWS Dodge City, KS                             | 17           |
| 2023 Weather Summary for Northwest Kansas<br>NWS Goodland, KS                            | 19           |
| Emergency Kit  | 21           |

### **Check out these additional resources**

**Helpful Weather Websites Seasonal Safety Campaigns** 

**<u>Lightning Safety Toolkits</u> StormReady Program** 

### **2023 Kansas Tornado Overview**

Tornadoes: 44 17 below the 1950-2023 average of 61

37 below the past 30 year average of 81 41 below the past 10 year average of 62

Fatalities: 0 Injuries: 2

**Longest track**: 11.59 miles (Chase County, April 19, EF2)

Strongest: EF2 (Brown County, May 12 & two in Chase County, April 19)

**Most in a county**: 9 (Chase County)

<u>Tornado days</u>: 19 (Days with one or more tornadoes)

Most in one day: 11 (May 11)

Most in one month: 20 (May)

First tornado of the year: February 26 (Seward Co., 4:42PM CST, EF0, 3.89 mile length, 10 yard width)

<u>Last tornado of the year</u>: October 12 (Mitchell Co., 2:39PM CST, EF0, 0.01 mile length, 20 yard width)

<u>Length of tornado season</u>: 229 days (Days between first and last tornado)

### **2023 Monthly Tornado Totals**

| Month   | Jan | Feb  | Mar | Apr   | May   | Jun  | Jul   | Aug  | Sep  | Oct  | Nov | Dec | Total |       |
|---------|-----|------|-----|-------|-------|------|-------|------|------|------|-----|-----|-------|-------|
| EF5     | 0   | 0    | 0   | 0     | 0     | 0    | 0     | 0    | 0    | 0    | 0   | 0   | 0     | 0%    |
| EF4     | 0   | 0    | 0   | 0     | 0     | 0    | 0     | 0    | 0    | 0    | 0   | 0   | 0     | 0%    |
| EF3     | 0   | 0    | 0   | 0     | 0     | 0    | 0     | 0    | 0    | 0    | 0   | 0   | 0     | 0%    |
| EF2     | 0   | 0    | 0   | 2     | 1     | 0    | 0     | 0    | 0    | 0    | 0   | 0   | 3     | 6.8%  |
| EF1     | 0   | 0    | 0   | 3     | 3     | 0    | 0     | 0    | 0    | 1    | 0   | 0   | 7     | 15.9% |
| EF0     | 0   | 1    | 0   | 5     | 6     | 3    | 2     | 0    | 0    | 1    | 0   | 0   | 18    | 40.9% |
| Unknown | 0   | 0    | 0   | 0     | 10    | 0    | 3     | 2    | 1    | 0    | 0   | 0   | 16    | 36.4% |
| Total   | 0   | 1    | 0   | 10    | 20    | 3    | 5     | 2    | 1    | 2    | 0   | 0   | 44    | 100%  |
| Percent | 0%  | 2.3% | 0%  | 22.7% | 45.5% | 6.8% | 11.4% | 4.5% | 2.3% | 4.5% | 0%  | 0%  |       |       |

Violent (EF4—EF5) in red, Strong (EF2-EF3) in yellow, Weak (EF0-EF1) in green, Unknown in orange. Monthly totals in gray. Tornadoes not causing damage ranked as unknown due to insufficient data to assign a rating. (Percent values may not add to 100% due to rounding)

Annual Highlights: The 2023 tornado season had less tornadoes than last year but more than 2021. Comparatively, in 2022, 56 tornadoes were recorded with 37 reported in 2021. The strongest tornado in 2023 was an EF-2, of which there were three (two on April 19<sup>th</sup> in Chase County from the same storm and one in Brown County on May 12<sup>th</sup>). The first EF-2 on April 19<sup>th</sup> occurred near Elmdale, KS. This tornado twisted and scattered metal posts of an outbuilding and totally destroyed a couple other outbuildings along with causing significant tree damage. The tornado was 11.59 miles long and had a maximum width of 880 yards. The second EF-2 of the day occurred near Saffordville, KS. This tornado damaged power lines along with minor damage to a home; the tornado continued into Morris County before ending. The path length was 4.59 miles long and had a maximum width of 300 yards. For the third EF-2 tornado, it formed near Hamlin, KS. Notable damage from this tornado included damaging the roof and siding of a house and completely destroying outbuildings. The path length was 1.48 miles long and had a maximum width of 500 yards.

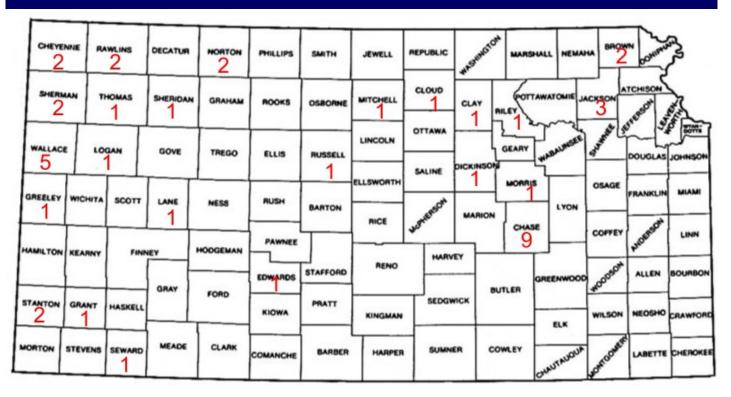
## **Kansas Tornado Statistics**

### by County 1950 - 2023 TORNADOES, FATALITIES, AND INJURIES

Legend: Tor = Tornado | Fat = Fatalities | Inj = Injuries

| County     | Tor | Fat | lnj | County            | Tor      | Fat | Inj     | County       | Tor      | Fat | lnj  |
|------------|-----|-----|-----|-------------------|----------|-----|---------|--------------|----------|-----|------|
| Allen      | 27  | 0   | 4   | Greenwood         | 47       | 0   | 18      | Pawnee       | 54       | 0   | 1    |
| Anderson   | 15  | 3   | 12  | Hamilton          | 33       | 0   | 1       | Phillips     | 41       | 0   | 1    |
| Atchison   | 16  | 0   | 11  | Harper            | 64       | 0   | 1       | Pottawatomie | 37       | 1   | 5    |
| Barber     | 41  | 0   | 2   | Harvey            | 50       | 1   | 63      |              |          | 2   | 40   |
| Barton     | 107 | 2   | 40  | Haskell           | 33       | 0   | 10      | Pratt        | 74<br>52 | 3   | 10   |
| Bourbon    | 19  | 0   | 7   | Hodgeman          | 59       | 0   | 4       | Rawlins      | 53       | 0   | 4    |
| Brown      | 48  | 0   | 5   | Jackson           | 37       | 4   | 17      | Reno         | 87       | 0   | 22   |
| Butler     | 90  | 28  | 226 | Jefferson         | 42       | 0   | 101     | Republic     | 63       | 0   | 3    |
| Chase      | 50  | 0   | 4   | Jewell            | 43       | 0   | 2       | Rice         | 50       | 0   | 6    |
| Chautauqua | 21  | 0   | 0   | Johnson           | 46       | 0   | 12      | Riley        | 33       | 0   | 51   |
| Cherokee   | 41  | 4   | 66  | Kearny            | 46       | 0   | 0       | Rooks        | 53       | 0   | 6    |
|            | 48  |     |     | Kingman           | 67       | 0   | 1       | Rush         | 53       | 0   | 8    |
| Cheyenne   |     | 0   | 0   | Kiowa             | 61       | 11  | 74      | Russell      | 82       | 1   | 7    |
| Clark      | 42  | 0   | 0   | Labette           | 43       | 1   | 29      | Saline       | 48       | 0   | 66   |
| Clay       | 46  | 1   | 31  | Lane              | 49       | 0   | 2       | Scott        | 58       | 1   | 1    |
| Cloud      | 53  | 1   | 8   | Leavenworth       | 31       | 2   | 30      | Sedgwick     | 90       | 13  | 362  |
| Coffey     | 24  | 0   | 5   | Lincoln           | 35       | 0   | 2       | Seward       | 40       | 0   | 15   |
| Comanche   | 44  | 0   | 2   | Linn              | 14       | 0   | 3       | Shawnee      | 56       | 18  | 528  |
| Cowley     | 85  | 77  | 293 | Logan             | 36       | 0   | 0       | Sheridan     | 46       | 0   | 0    |
| Crawford   | 37  | 4   | 43  | Lyon              | 50       | 7   | 222     | Sherman      | 116      | 0   | 0    |
| Decatur    | 51  | 0   | 5   | Marion            | 51       | 1   | 2       | Smith        | 45       | 0   | 2    |
| Dickinson  | 44  | 1   | 17  | Marshall          | 41       | 0   | 1       | Stafford     | 73       | 3   | 5    |
| Doniphan   | 20  | 0   | 2   | McPherson         | 55       | Ĭ   | 16      | Stanton      | 26       | 0   | 0    |
| Douglas    | 43  | 1   | 64  |                   |          | 1   |         | Stevens      | 25       | 1   | 5    |
| Edwards    | 57  | 0   | 7   | Meade             | 57       | 0   | 0       | Sumner       | 88       | 5   | 14   |
| Elk        | 26  | 2   | 8   | Miami<br>Mitchell | 23<br>52 | 4   | 10<br>5 | Thomas       | 59       | 0   | 1    |
| Ellis      | 66  | 0   | 6   |                   |          | 0   |         | Trego        | 63       | 5   | 101  |
| Ellsworth  | 51  | 0   | 0   | Montgomery        | 36       | 1   | 1 -     | Wabaunsee    | 44       | 1   | 26   |
| Finney     | 100 | 1   | 41  | Morris            | 37       | 0   | 7       | Wallace      | 46       | 0   | 4    |
| Ford       | 113 | 0   | 2   | Morton            | 20       | 1   | 2       | Washington   | 41       | 2   | 12   |
| Franklin   | 30  | 3   | 34  | Nemaha            | 40       | 0   | 3       | Wichita      | 35       | 0   | 4    |
| Geary      | 21  | 0   | 3   | Neosho            | 31       | 0   | 4       | Wilson       | 16       | 0   | 0    |
| Gove       | 59  | 0   | 3   | Ness              | 53       | 0   | 4       | Woodson      | 12       | 0   | 8    |
| Graham     | 43  | 0   | 0   | Norton            | 32       | 0   | 0       |              |          |     |      |
| Grant      | 27  | 0   | 9   | Osage             | 48       | 17  | 6       | Wyandotte    | 10       | 2   | 36   |
| Gray       | 55  | 0   | 3   | Osborne           | 46       | 0   | 13      | Total        |          |     |      |
| Greeley    | 43  | 0   | 0   | Ottawa            | 35       | 2   | 12      | I Otal       | 4963     | 237 | 2955 |

# Kansas Tornadoes 2023



### 44 tornadoes impacting 24 counties

### **Kansas Tornado Facts**

| Days with more | than 20 tornadoes | Kansas Tornado Count by Decade |  |  |  |  |
|----------------|-------------------|--------------------------------|--|--|--|--|
| <u>Date</u>    | #Tornadoes        | 1950s: 560                     |  |  |  |  |
| 05/23/08       | 70                | 1960s: 457                     |  |  |  |  |
| 04/14/12       | 43                | 1970s: 303                     |  |  |  |  |
| 06/15/92       | 39                | 1980s: 339                     |  |  |  |  |
| 05/05/07       | 36                | 1990s: 789                     |  |  |  |  |
| 05/24/16       | 34                | 2000s: 1192                    |  |  |  |  |
| 06/04/55       | 33                | 2010s: 768                     |  |  |  |  |
| 05/29/04       | 28                | 2020s: 154                     |  |  |  |  |
| 10/26/06       | 28                |                                |  |  |  |  |
| 05/25/97       | 25                |                                |  |  |  |  |
| 06/09/05       | 25                | Most Tornadoes in One Episode  |  |  |  |  |
| 05/15/91       | 24                | May 23, 2008 70 Tornadoes      |  |  |  |  |
| 07/07/04       | 23                | April 14, 2012 43 Tornadoes    |  |  |  |  |
| 05/06/15       | 22                | June 15-16, 1992 41 Tornadoes  |  |  |  |  |
| 04/26/91       | 21                | ·                              |  |  |  |  |
| 06/15/09       | 21                |                                |  |  |  |  |
|                |                   |                                |  |  |  |  |
|                |                   |                                |  |  |  |  |

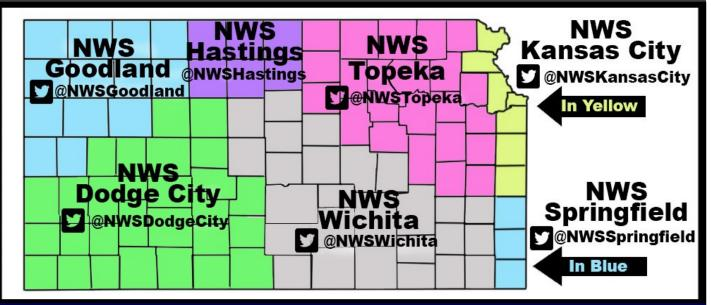
## Did you know...

There are seven National Weather Service offices that serve portions of Kansas!

National Weather Service (NWS) offices serving Kansas are located in Goodland; Dodge City; Wichita; Topeka; Hastings, Nebraska; Pleasant Hill (Kansas City), Missouri; and Springfield, Missouri. Each office is staffed by a team of highly trained meteorologists, technicians, electronics technicians, information technology specialists, hydrologists, and administrative assistants. The NWS offices are staffed 24 hours a day, seven days a week, 365 days a year.

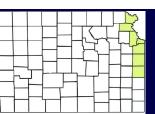
Contact the NWS office in your area to learn more about weather, weather safety, NOAA Weather Radio, office tours, or to learn more about careers in meteorology in the NWS or in NOAA.

We are here to serve you!



The following pages contain 2023 weather summaries for each NWS office. Here is severe weather terminology you may encounter.

- Severe Thunderstorm The National Weather Service issues severe thunderstorm warnings
  for storms that are currently or are capable of producing winds of 58 mph or stronger and/or
  hail one inch in diameter or larger. Severe thunderstorms are often much stronger than this
  minimum criteria, so it is a good idea to take severe thunderstorm warnings seriously.
- Tornado A tornado is a violently rotating column of air in contact with the ground either as a
  pendant from a cumuliform cloud or underneath a cumuliform cloud, and it is often (but not always) visible as a funnel cloud. A funnel cloud is a condensation cloud typically funnel-shaped
  and extending outward from a cumuliform cloud and is associated with a rotating column of air
  that may or may not be in contact with the ground.
- Flash Flood A flash flood is flooding that occurs very rapidly and usually within six hours of heavy rainfall. Flash flooding may occur along creeks, rivers or streams. It can also occur in low lying or urban areas where drainage is poor. Water levels can rise very quickly during flash flooding including locations that did not receive the heavy rainfall but are located downstream from areas that received an extreme amount of rainfall. Flash flooding can occur in the winter months when rain falls on existing snowpack and causes it to melt rapidly. Flooding is the number one severe weather killer in the U.S.



## **2023 Weather Summary Extreme East Central and Northeast Kansas**





Severe Thunderstorm **Warnings** 



Confirmed Tornadoes





**Strongest Wind Gust:** 

89mph 4 WSW Shawnee on 7/14



**Largest Hail:** 

\_Tennis Ball (2.5" diameter) 2 W Lenexa on 9/23



**Hottest Temperature: Olathe (OJC)** 

105°F (8/25)



**10** Most 100°+ Days: 10 - Gardner (OJC)



**Coldest Temperature: Olathe** (OJC) and Gardner (IXD)

**5°F** (1/29 & 1/30)



**Most 32° or Lower Days:** Olathe (IXD) & Gardner (OJC)



36.18" Most Annual **Precipitation:** Gardner (IXD)

(1.36" below average)



**Highest 1-Day Rainfall:** 

2.72" Gardner (IXD) on 10/25



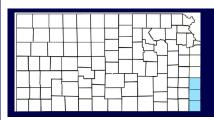
# 2023 Eastern Kansas: By the Numbers

|                                | Gardner<br>(Olathe New Century Airport) | Olathe<br>(Johnson Co. Exec. Airport) |  |
|--------------------------------|---|---------------------------------------|--|
| Hottest Temperature            | 104°<br>7/28, 8/24, 8/25                | 105°<br>Aug 25                        |  |
| Highest Heat Index             | 122°<br>Aug 20                          | 122°<br>Aug 20                        |  |
| 100°+ Days                     | 10                                      | 9                                     |  |
| Coldest Temperature            | 7°<br>Jan 31 & Feb 1                    | 9°<br>Jan 25 & Feb 1                  |  |
| Lowest Wind Chill              | -5°<br>Jan 29 & 30                      | -5°<br>Jan 30                         |  |
| 32° or Lower Days              | 7                                       | 7                                     |  |
| Annual Precipitation           | 36.18"                                  | 32.57"                                |  |
| Highest 1-Day<br>Precipitation | 2.72"<br>Oct 25                         | 2.31"<br>Oct 25                       |  |

# Check out a storm identification and weather safety training presentation near you this spring!

Each spring, the National Weather Service offices that serve the state of Kansas conduct storm identification and weather safety training sessions in most counties in the state. The sessions are free and open to the public. These presentations provide a great deal of information on severe weather in Kansas including ways to get weather information from the National Weather Service. You can also meet a meteorologist from your local office.

The schedule for storm identification training sessions varies in each community, please check out <a href="https://www.weather.gov">www.weather.gov</a> and click your location for more information on a training session in your area. Otherwise use this link: <a href="https://bit.ly/40ksxUg">https://bit.ly/40ksxUg</a>



### **2023 Weather Summary Southeast Kansas** National Weather Service - Springfield, MO



Severe **Thunderstorm Warnings** 



Confirmed **Tornadoes** 



**Strongest Wind Gust:** 

79mph Fort Scott on 7/14



**Largest Hail:** 

Ping Pong (4" diameter) Crawford Co. on 4/15



**Hottest Temperature: Fort Scott** 

04°F (8/21)



Most 100°+ Days:



**Coldest Temperature: Fort Scott** 

**1** ° **F** (1/31 & 2/1)



**Most 32° or Lower Days: Pittsburg** 



**Precipitation: Pittsburg** 

(5.1" below average)



**\*\*** 2.2"

**Most Annual** Snowfall

**Farlington** 

(About 7.3 below average)



Highest 1-Day Rainfall: 4.89" Pittsburg on 7/13



**Highest 1-Day Snowfall:** 1.8" Farlington on 1/25

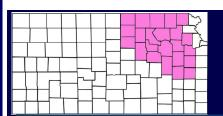


# 2023 Far Southeast Kansas: By the Numbers

|                         | Columbus | Pittsburg | Ft Scott |
|-------------------------|----------|-----------|----------|
| Hottest                 | 97°      | 103°      | 104°     |
| Temperature             | Sep 6    | Aug 21    | Aug 21   |
| Coldest                 | 17°      | 14°       | 10°      |
| Temperature             | Nov 1    | Feb 1     | Feb 1    |
| Annual<br>Precipitation | 39.38"   | 42.79"    | 27.92"   |
| Highest 1-Day           | 4.64"    | 4.75"     | 1.83"    |
| Precipitation           | Aug 5    | Jul 13    | Sep 24   |
| Annual<br>Snowfall      | 1.6"     | 1.5       | 0.0      |
| Highest 1-Day           | 1.0"     | 1.0"      | 0.00     |
| Snowfall                | Jan 25   | Jan 25    |          |

In a year in which drought was the most captivating weather element, there were once again fewer severe storms including no confirmed tornadoes. The most significant severe thunderstorm event of the year in far southeast Kansas involved a pair of storms that moved through Bourbon County with the first just before midnight on April 4th that produced measured 79 mph winds at Fort Scott and a second damaging wind storm 90 minutes later. Together these storms resulted in nearly a half million in damages to homes and businesses. Several other storms produced wind damage during the year with noteworthy storms from July 12-14th producing up to 70 mph winds causing over \$250,000 in damages across parts of Bourbon and Crawford counties. These storms also led to flash flooding in Pittsburg with several water rescues. There were over 15 nickel to quarter sized hail events mainly in March and April with the largest being ping pong sized hail which fell to the southeast of Pittsburg on April 15th.

Varying amounts of rainfall led to far southeast Kansas remaining in stages of drought throughout 2023 causing estimated crop losses in excess of \$2M across Bourbon, Crawford and Cherokee counties as well as damages to cattle production. As 2023 ended, the region remained in Moderate to Severe Drought.



### **2023 Weather Summary Northeast and East Central Kansas** National Weather Service - Topeka, KS



261

Severe **Thunderstorm** Warnings\*





Most since 2019, 3rd highest since 1986 Highest 2023 daily total: 30 on 4-19\*

Strongest was EF-2. **Brown Co. on 5/12.** 



Strongest Wind Gust:

90mph Jefferson Co. on 6/30



**Largest Hail:** 

Softball (4" diameter) Wabaunsee Co. on 6/30.



**Topeka Hottest Temperature** 

111°F (8/19)



Topeka Days of 5 100°+ High **Temperatures** 

7 days in a row from August 19-25\* Heat indices of 110-130°F



**Topeka Coldest Temperature** 

**8°F** (1/31, 2/1 & 2/3)



27.33" Topeka Total Precipitation



\*\* 12.5 "Topeka Total Snowfall

9.20" below normal for the year (Jan. through Dec.)

4.6" below normal for the year (Jan. through Dec.)



**Highest Event Rainfall:** 6.00" in Franklin Co. on 5/30-31



**Highest Event Snowfall:** 6" in Washington Co. on 1/21-22

The 2023 severe weather season across northeastern Kansas featured ten tornadoes, one microburst, several events with over 80 mph winds and very large hail.

The first impactful event occurred during the evening hours of April 19th. A series of storms produced an EF-1 tornado in Morris County, an EF-0 tornado in Riley County, and a microburst with estimated winds of 90 mph that impacted Clay Center which caused widespread tree damage. Another complex of severe storms moved through the area during the day on May 9th producing two small tornadoes, one in Cloud County and one in Clay County.

Only a few days later, five tornadoes occurred on May 12th including the largest tornado of the season - an EF-2 in Brown County that also produced 2" diameter hail. Winds were estimated to reach 112 mph with that tornado and damage included destroyed outbuildings, home and tree damage. Jackson County saw three smaller tornadoes that day as well.

Tornado Northwest of Hiawatha, KS on May 12, 2023



Tornado North of Whiting, KS on May 12, 2023



Late June was another active period in northeast Kansas. On the morning of the 29th, a large supercell thunderstorm moved through far northern Kansas and produced widespread 80 mph winds in that area. The next day, supercell thunderstorms caused 70 to 90 mph winds, the strongest of which occurred in Jefferson County, and very large hail. A squall line of thunderstorms then impacted Independence Day festivities as a cluster of storms in Nebraska developed into a severe line of storms in northern Kansas that evening. Wind gusts of 80 mph were reported. There were three more events later in July that produced winds of 80 to 85 mph and one landspout tornado in Dickinson County.

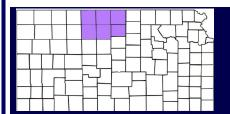
Outside of severe thunderstorms and tornadoes, northeast Kansas also experienced seven straight days of triple digit heat from August 19th-25th. At times temperatures exceeded 110 degrees and heat indices exceeded 120 degrees. Widespread drought also impacted the area from March through November. Finally, an early season impactful snowstorm occurred on November 25th. Amounts of 6 to 10 inches were common from Emporia through the Topeka area.



Also be sure to check if your county emergency manager has a facebook page for your county.

### Be sure to find your local NWS office on facebook

NWSDodgeCity NWSGoodland NWSHastings NWSKansasCity NWSSpringfield NWSTopeka NWSWichita



# 2023 Weather Summary North Central Kansas National Weather Service - Hastings, NE



Severe
108 Thunderstorm
Warnings



October 3: Most warnings in one day (15)



Strongest Wind Gust:

May 9: 81 mph near Osborne



Confirmed Tornado

October 12: Brief tornado 2.5 miles west of Beloit. Rated: EF-U (no damage)



July 16: Tea Cup (3" diameter)
11 miles southwest of Osborne



**NC Kansas Hottest Temperature** 

110°F (August 20)

Webster Dam and Plainville



78°F (July 27)



Lovewell Dam



**NC Kansas Coldest Temperature** 

**-4° F** (Jan. 31 & Feb. 1)

Phillipsburg/Smith Center/Kirwin Dam

NC Kansas Coldest Daytime High Temperature

6°F

Lovewell Dam (1/30)



Highest Total Precipitation - 29.56" in Lebanon Lowest Total Precipitation - 20.86" in Cawker City



**Highest Total Snowfall - 24.7" in Plainville** 



Highest 1-Day Rainfall: August 26: 3.60" near Lebanon



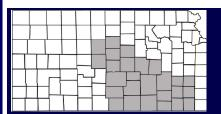
Highest 1-Day Snowfall: January 19: 9" in Logan



# 2023 In North Central Kansas: By the Numbers

(Jewell, Mitchell, Osborne Phillips Rooks and Smith counties)

|  | Smith<br>Center                 | Plainville       | Beloit                          |
|--|---------------------------------|------------------|---------------------------------|
| Hottest<br>Temperature                     | 106°<br>July 27 & 29<br>Aug. 20 | 110°<br>Aug 20   | 106°<br>July 29<br>Aug. 20 & 26 |
| 100°+ Days                                 | 14                              | 17               | 11                              |
| Coldest<br>Temperature                     | -4°<br>Feb. 1                   | -1°<br>Feb. 24   | 2°<br>Jan. 23 & 31              |
| # of days<br>Average Temp.<br>32° or Lower | 55                              | 53               | 49                              |
| Annual (2023)<br>Precipitation             | 25.23"                          | 21.09"           | 22.52"                          |
| Highest 1-Day<br>Precipitation             | 2.06"<br>June 3                 | 1.53"<br>July 15 | 2.10"<br>Aug. 26                |
| Annual (2023)<br>Snowfall                  | 16.2"                           | 24.7"            | 12.6"                           |
| Highest 1-Day<br>Snowfall                  | 5.0"<br>Jan. 22                 | 5.8"<br>Feb. 16  | 5.0"<br>Dec. 25                 |
| Highest 1-Day<br>Snow Depth                | 7"<br>Jan. 22 & 23              | 6"<br>Feb. 16    | 6"<br>Dec. 26                   |



### **2023 Weather Summary** Central, South Central & Southeast Kansas National Weather Service - Wichita, KS



Severe 255 Thunderstorm **Warnings** 





Most since 2019, Average since 1990: 257 Highest 2023 daily total: 19 on 7/14

Strongest was EF-2 Chase Co. on 4/19



**Strongest Wind Gust:** 

85mph Yater Center on 7/14 **Great Bend on 7/16** 



**Largest Hail:** 

Softball (4" diameter) Chase Co. on 4/19 Barton Co. on 7/16



**Hottest Temperature: Salina** 

113°F (8/19)



25 Most 100°+ Days: Hutchinson 10SW



**Coldest Temperature: Lincoln** and Russell

(1/31 & 2/1)



**Most 32° or Lower Days:** Russell



38.99" Most Annual **Precipitation: Anthony** 

(5.85" above average)



₩ 16.5" Most Annual

Snowfall

Hillsboro 5 S, Lyons 8 NE

(About 4 inches above average)



**Highest 1-Day Rainfall:** 4.95" Fredonia on 5/13

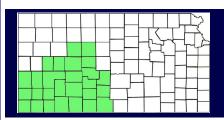


**Highest 1-Day Snowfall:** 14" Marion 5 NNE on 11/26



# 2023 Central & Southeast Kansas: By the Numbers

|                                | Wichita                | Salina          | Chanute         | Russell                |
|--------------------------------|------------------------|-----------------|-----------------|------------------------|
| Hottest<br>Temperature         | 111°<br>Aug 19         | 113°<br>Aug 19  | 106°<br>Aug 2   | 107°<br>Jul 28         |
| Highest Heat<br>Index          | 112°<br>Jul 12, Aug 22 | 115°<br>Aug 20  | 125°<br>Aug 21  | 109°<br>Jul 25, Aug 19 |
| 100°+ Days                     | 20                     | 20              | 14              | 18                     |
| Coldest<br>Temperature         | 7°<br>Jan 31           | 6°<br>Feb 1     | 12°<br>Jan 31   | 1°<br>Jan 31           |
| Lowest Wind<br>Chill           | -7°<br>Feb 23          | -14°<br>Feb 23  | 2°<br>Jan 31    | -20°<br>Feb 23         |
| 32° or Lower<br>Days           | 7                      | 10              | 3               | 14                     |
| Annual<br>Precipitation        | 30.77"                 | 23.35"          | 31.35"          | 21.76"                 |
| Highest 1-Day<br>Precipitation | 4.24"<br>Oct 25        | 1.52"<br>Jun 30 | 2.46"<br>Aug 13 | 1.98"<br>Aug 4         |
| Annual<br>Snowfall             | 9.6"                   | N/A             | N/A             | N/A                    |
| Highest 1-Day<br>Snowfall      | 7.8"<br>Nov 25         | N/A             | N/A             | N/A                    |



### **2023 Weather Summary** Southwest Kansas National Weather Service - Dodge City, KS



Severe 304 Thunderstorm **Warnings** 





**Strongest Wind Gust:** 

95mph Jetmore on 2/27



**Largest Hail:** 

Softball (4" diameter) Pawnee Co. and Morton Co



**Hottest Temperature: Jetmore** 

109°F (8/19)



Most 100°+ Days:
Medicine Lodge



**Coldest Temperature: Syracuse** 

(1/31)



**Most 32° or Lower Days:** 

**Garden City** 



(7/6)

**Most Annual** 30.78" Precipitation: Medicine Lodge



\*\* 16.3" Most Annual Snowfall

**Dodge City** 



**Highest 1-Day Rainfall:** 5.43" Lake City

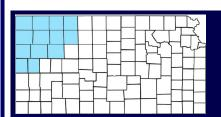


**Highest 1-Day Snowfall:** 10" Dighton on 1/21



## 2023 Southwest Kansas: By the Numbers

|                           | Dodge City     | Garden City | Medicine |
|---------------------------|----------------|-------------|----------|
|                           | area           | regional    | Lodge    |
| Hottest Temperature       | 107°           | 101°        | 106°     |
|                           | Aug 19         | Jul 17      | Aug 21   |
| Highest Heat Index        | 108            | 107         | 116      |
|                           | Jul 17         | Jul 25      | Jul 12   |
| 100°+ Days                | 16             | 3           | 21       |
| Coldest Temperature       | 4°             | -1°         | 7°       |
|                           | Feb 23         | Jan 31      | Jan 31   |
| Lowest Wind Chill         | -18°           | -19°        | -6°      |
|                           | Feb 23         | Feb 23      | Jan 29   |
| 32° or Lower Days         | 9              | 11          | 6        |
| Annual Precipitation      | 24.10"         | 23.87"      | 30.78"   |
| Highest 1-Day             | 3.27"          | 2.64"       | 5.27"    |
| Precipitation             | Jul 20         | Jul 7       | Jul 5    |
| Annual Snowfall           | 16.3"          | N/A         | 8.0"     |
| Highest 1-Day<br>Snowfall | 7.4"<br>Jan 21 | N/A         | N/A      |



### **2023 Weather Summary Northwest Kansas** National Weather Service - Goodland, KS



Severe 413 Thunderstorm **Warnings** 





Second highest since 1986

Strongest was EF-1. Highest 2023 daily total: 29 on 8-7 Cheyenne and Wallace Co. on 5/11, and Norton County on 10/3.



Strongest Wind Gust:

110 mph Norton Co. on 8/5



**Largest Hail:** 

Softball (4" diameter) Rawlins Co. on 8/7.



**Goodland Hottest Temperature** 

102°F (7/25)



**Goodland Days of** 100°+ High **Temperatures** 

(7/24-25 and 9/1-2)



**Goodland Coldest Temperature** 

-6°F (1/31)





**Goodland Total** 



**Goodland Total** 

3.08" above normal for the year

2.5" above normal for the year



**Highest Event Rainfall:** 6.30" in Rawlins Co. on 5/25-28



**Highest Event Snowfall:** 14" in Norton Co. On 1/19-23

There were a total of 17 tornadoes reported this past year in northwest Kansas. The first tornado began on May 10<sup>th</sup> in Sheridan County, and the last one was on October 3<sup>rd</sup> in Norton County. The strongest tornado for the year was an EF-1, which occurred three different times: May 11<sup>th</sup> in Cheyenne County, May 11<sup>th</sup> in Wallace County, and October 3<sup>rd</sup> in Norton County. Nearly all of the tornadoes for northwest Kansas occurred on May 11<sup>th</sup>. Aside from tornadoes, the highest estimated thunderstorm wind gust of 110 MPH occurred on August 5<sup>th</sup> in Almena based on damage caused by the winds. The largest hail reported was four inches which occurred on August 7<sup>th</sup> in southwest Rawlins County.

Large limb from hackberry tree broken off in Almena. Courtesy of NWS damage survey.

#### May 11th Severe Weather Outbreak

An unseasonably strong weather system moved over the Tri-State Area from the Desert Southwest. On May 10<sup>th</sup> numerous showers and thunderstorms had contributed to widespread heavy rainfall. The storm activity continued onto the 11<sup>th</sup> when thunderstorms began to develop during the morning hours with the intensity of the storms increasing as the day progressed.

The severe weather reached a peak during the afternoon. During this time there were scattered thunderstorms across northwest Kansas. The environment was exceptionally favorable for any thunderstorm updraft to rotate which would allow tornadoes to form with any thunderstorm. However, nearly all of the updrafts which fueled the thunderstorms were not tall enough to support large hail even

though they were rotating enough to support tornado development. As a result, there were almost no reports of hail with these thunderstorms. Of the few hailstones that were reported, the largest was half dollar size near Sharon Springs.

Nearly all of the tornadoes on the 11th occurred over open country. The tornado which caused the most damage was an EF-1 in Wallace County. It formed just south of the high school in Weskan causing damage to the new bleachers that were purchased by a community fundraiser and had just been installed. The tornado also caused damage to the roof of the school building that had been repaired from storm damage that had occurred last year. Even though this tornado caused the most damage, it only had a path length of a mile and a quarter. Conversely one of the longest tornado path lengths was almost eight and a half miles. This one, also in Wallace County, only impacted one residence, breaking sliding glass windows and lifting part of the porch roof back onto the house. The shortest path length was three

quarters of a mile long in southeast Sherman County. There were ten tornadoes in northwest Kansas on this day which is nearly half of the annual number of tornadoes during a typical year.

There was one report of thunderstorm winds during the afternoon. The report came from Campus in Gove County. Thunderstorm wind gusts were estimated to be 60-65 MPH.

By mid evening the threat for tornadoes ended as temperatures cooled. However the threat for hazardous weather continued. The environment was rich with moisture, which allowed the storm activity to produce high rainfall rates. A compounding problem was the training characteristics of the thunderstorms, bringing repeated rounds of heavy rainfall to the same location. The town of Ludell was impacted the most by the repeated rounds of heavy rainfall. Beaver Creek, which flows by Ludell, was full of water from the heavy rainfall upstream during the day. The added water from Beaver Creek exacerbated the flooding situation at Ludell, causing flood waters to go over the road between Ludell and Herndon. Flooding continued into the early morning hours of the 12th.



Tornado south of Weskan. Courtesy of Cameron Nixon

### **Emergency Kit**

### Make sure your emergency kit is ready to go!

- ✓ First Aid Kit
- √ 3 day supply of water/non-perishable food (for each family member including pets)
- Change of clothes/shoes for each family member





- ✓ Prescription medicine & special needs items
- Battery powered radio & NOAA Weather radio
- Cash & credit card
- ✓ Flashlight & extra batteries
- ✓ Whistle (to call for help)
- ✓ Cell phone & charger (solar/battery powered)

## Do you have a NOAA Weather Radio?

#### What is it?

NOAA Weather Radio (NWR) broadcasts National Weather Service warnings, watches, forecasts and other hazard information 24 hours a day.

#### How does it notify you?

Weather radios equipped with a special alarm tone feature can sound an alert and give you immediate information about a life-

threatening situation. During an emergency,

NWS forecasters will send out a special tone to activate weather radios in the listening area.



### Where do you get a NWR?

You can buy receivers at many retail outlets such as electronics, department, sporting goods, and boat and marine accessory stores and their catalogs as well as online at: <a href="http://www.nws.noaa.gov/nwr/info/nwrrcvr.html#residential">http://www.nws.noaa.gov/nwr/info/nwrrcvr.html#residential</a>

#### How much does it cost?

Prices vary from \$20 and up depending on the model.

#### **Options for those with special needs?**

The hearing- and visually impaired can get these warnings by connecting weather radios with alarm tones or other such as strobe lights, pagers, bed-shakers, personal computers and text printers.

Public safety experts agree: a NOAA Weather Radio should be standard equipment in every home.